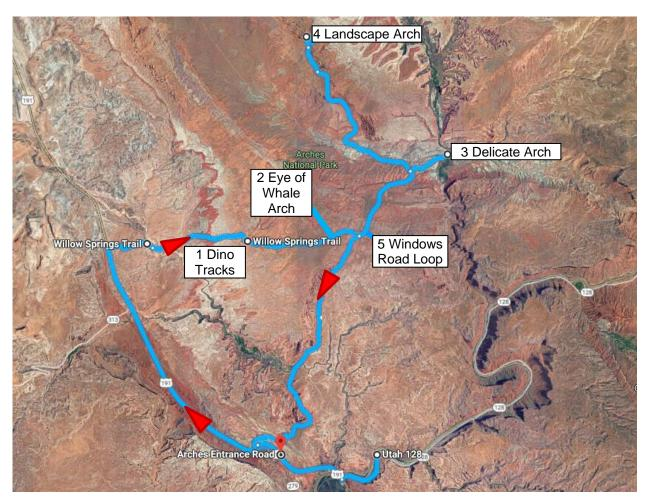
Willow Springs and Arches National Park

Route Highlights:

Willow Springs Dino Tracks Eye of the Whale Arch Delicate Arch Landscape Arch The Windows Road loop



Start: 9:00 AM End: 5:00 PM

Total miles: 61.6
Paved Miles: 50.0
(12+ 3.9 +7.3 + 26.8)
Dirt Miles: 11.6

(3.4 + 8.2)

Leg 1Camp Syncro to Willow Springs Jct



Google Time 13 Minutes

Stops None

Time 20 minutes

Time of Day 9:00AM 9:20AM



Segment	Miles	On	Start	End	Action
Camp Syncro to 191	1.6	128	0.0	1.6	Turn RIGHT (north)
128 to Willow Springs Jct	10.4	191	1.6	12.0	Turn LEFT (west)
RESET ODOMETER					

Leg 2 Willow Springs Jct to Dino Tracks



Google Time 16 Minutes

Stops None

Time 25 minute

Time of Day 9:20AM

9:45AM



Segment	Miles	On	Start	End	Action
1 East	1.4	WSR	0.0	1.4	Turn LEFT (northeast)
2 East	2.0	WSR	1.4	3.4	STOP - Dinosaur Tracks on right

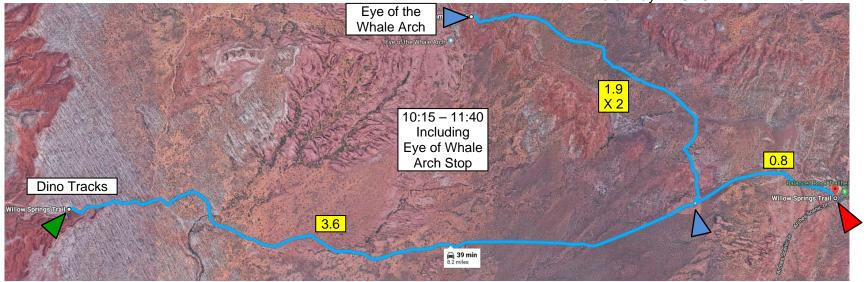
RESET ODOMETER

STOP at Dinosaur Tracks 30 minutes

Time of Day 9:45AM

10:15AM

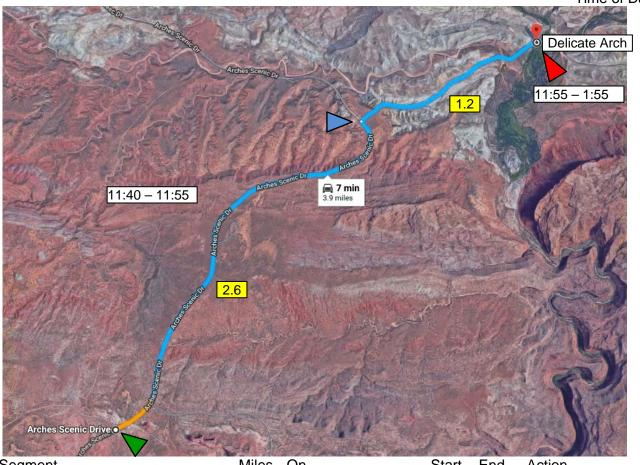
Leg 3MilesGoogle TimeStopsTimeTracks to Whale Eye & Arches Scenic Dr8.2 Miles39 MinutesEye of Whale Arch
Time of Day1 hr 25 min
10:15AM11:40AM



Segment	Miles	On	Start	End	Action 40 min 9:45 – 10:25
1 East	3.6	WSR	0.0	3.6	Turn LEFT (north)
2 North	1.9	???	3.6	5.5	STOP - Eye of the Whale Arch on left
STOP at Eye of the Whale Arch	30 m	inutes			Time of Day 10:25AM 10:55AM
3 South 4 East	1.9 0.8	??? WSR	5.5 7.4	7.4 8.2	Turn LEFT (east) Turn LEFT (north) on Arches Scenic Drive 11:40

RESET ODOMETER

Leg4MilesGoogle TimeStopsTimeWillow Springs Rd to Delicate Arch Parking3.9 Miles7 MinutesNone15 minutesTime of Day11:40AM11:55AM



<u>Segment</u>	Miles	On	Start	End	Action
1 Northeast	2.6	Arches Scenic Dr	0.0	2.6	Turn RIGHT (east)
2 East	1.2	Delicate Rd	2.6	3.9	STOP - Parking lot on left

RESET ODOMETER

Options: A. Hang out here and have a long lunch

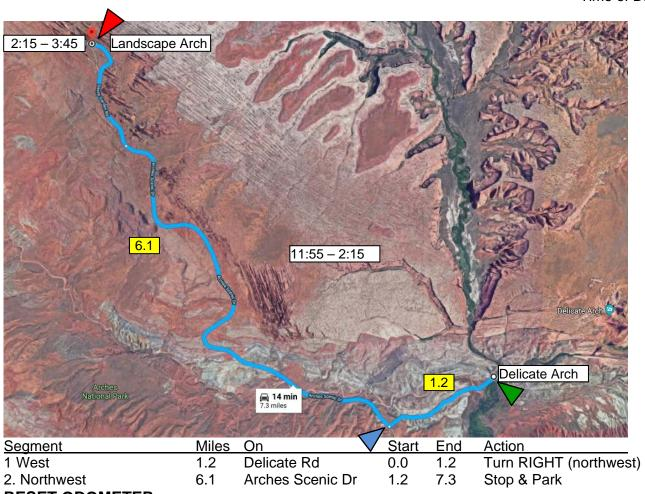
B. Take the <u>strenuous</u> hike to Delicate Arch. 3 miles roundtrip – 2 hours. Those hiking to the arch (not the viewpoint) will need to <u>leave immediately and eat their lunch on the way</u>. There is not time for both a leisurely lunch and the hike.

C. Drive 1 mile further up Delicate Arch Rd, park in next lot. Take 100 yd to 0.5 mile walks to Delicate Arch viewpoints

Stop time in Delicate Arch area: 2 hours to have lunch and hike.

11:55AM to 1:55PM

Leg5MilesGoogle TimeStopsTimeDelicate Arch Parking to Landscape Parking7.3 Miles14 MinutesNone20 minutesTime of Day1:55PM2:15PM



RESET ODOMETER

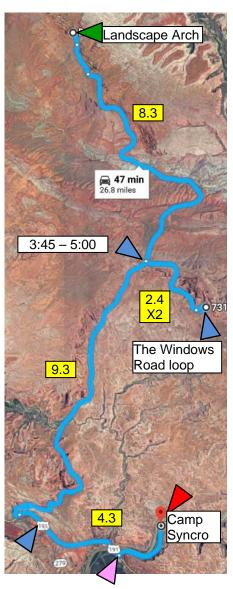
Options:

- A. Hang out here and enjoy the views
- B. Take the easy hike to Landscape Arch. 1.5 miles roundtrip 60 minutes.
- C. Separate from the group and continue past Landscape up to Devil's Garden. 5.7 miles additional past Landscape Arch 7.2 miles and about 4 hours roundtrip from the parking area.

Stop time in Landscape Arch area: 1.5 hours to see this area and hike to Landscape Arch

2:15PM to 3:45PM

Leg6MilesGoogle TimeStopsTimeLandscape Arch to Camp Syncro (Goose Island)26.8 Miles47 MinutesNone1 hr 15 minTime of Day3:45PM5:00PM



Segment	Miles	On	Start	End	Action
1 South	8.3	Arches Scenic Dr	0.0	8.3	Turn LEFT (northwest)
2.East / southeast to WR	2.4	Windows Road Loop	8.3	10.7	Stop somewhere
3 Northwest to ASD	2.4	Windows Road Loop	10.7	13.1	Turn LEFT

Expect to stop somewhere along *The Windows Road* loop to check out the rocks & views

4 South to NP Entrance Stn	9.3	Arches Scenic Loop	13.1	22.4	Exit Arches NP
5 South and east	4.3	Hwy 191 and 128	22.4	26.7	STOP at Camp Syncro

Rest